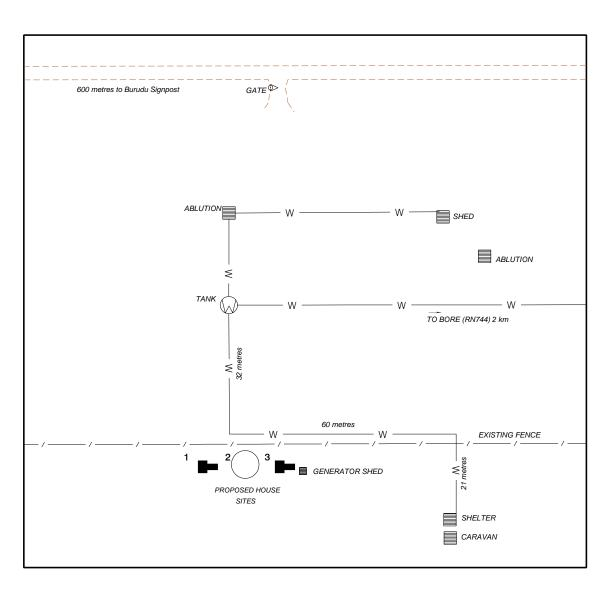
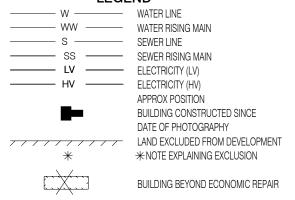


## **LOCALITY DIAGRAM**




## LEGEND



NOTE: The position of all services is approximate only.

## LAND AVAILABLE FOR FUTURE DEVELOPMENT



## CORRECTIONS/UPDATES

INDIGENOUS COMMUNITY PLANNING Planning Branch Dept of Planning and Infrastructure GPO Box 1680 DARWIN NT 0801 TEL: (08) 8999 1300 FAX:(08) 8999 7452

	NOT TO SCALE							
	20	10	0	20	40			
N			Me	etres				
Northern Terr	itory Gove	ernment	t					
Department of F	lanning and	Infrastruc	ture					
PREPARED BY DEPARTM	MENT OF PLA	ANNING A	ND INFRASTF	RUCTURE				
© NORTHERN TERRITO	ORY OF AUST	RALIA						

REFERENCE DRAWINGS	AMENDMENTS				
HEI EHEITOE BIBTOTIO	No.	Date	Description	Authorised	
	1	JAN '05	MAP CREATED FROM SKETCH	L. WERNER	
	2	NOV '06	NEW HOUSES LOTS 1 AND 3	RAS	
	3				
SURVEYED:			LAST UPDATED BY FRF JAN '07		

JULALIKARI BURAMANA			
ABORIGINAL CORPORATION			

COMMUNITY MAP
BURUDU
(RANKEN)

1019