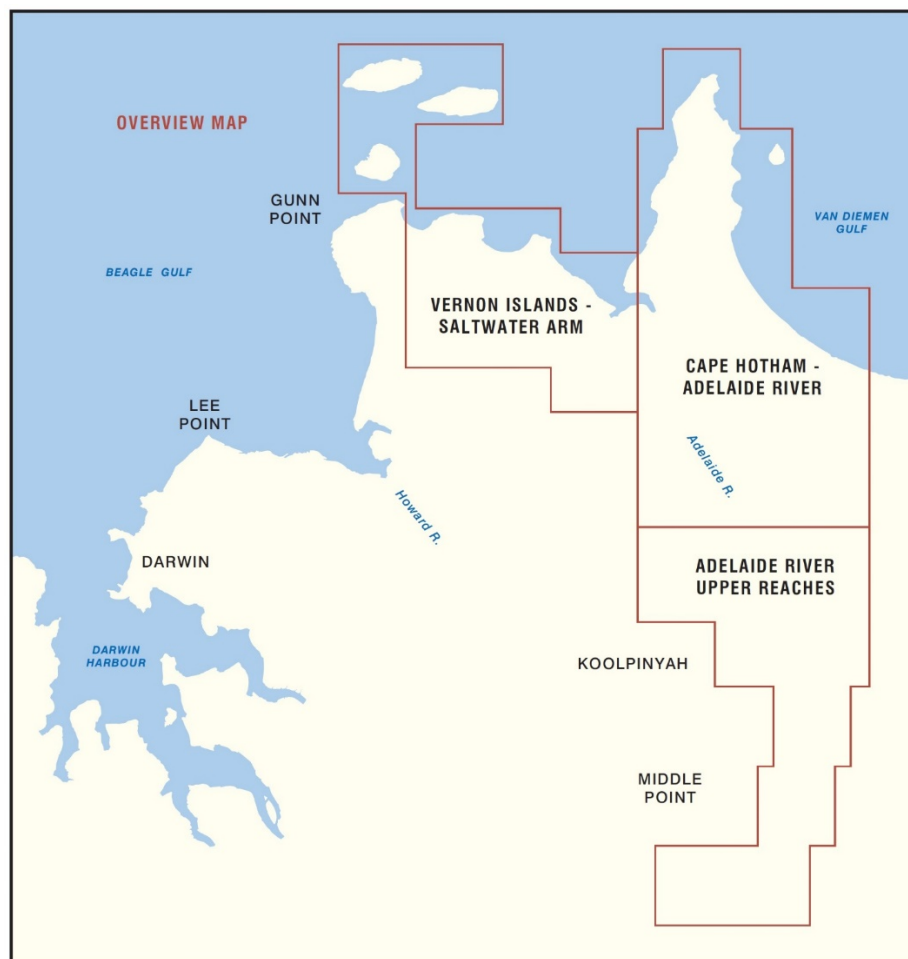


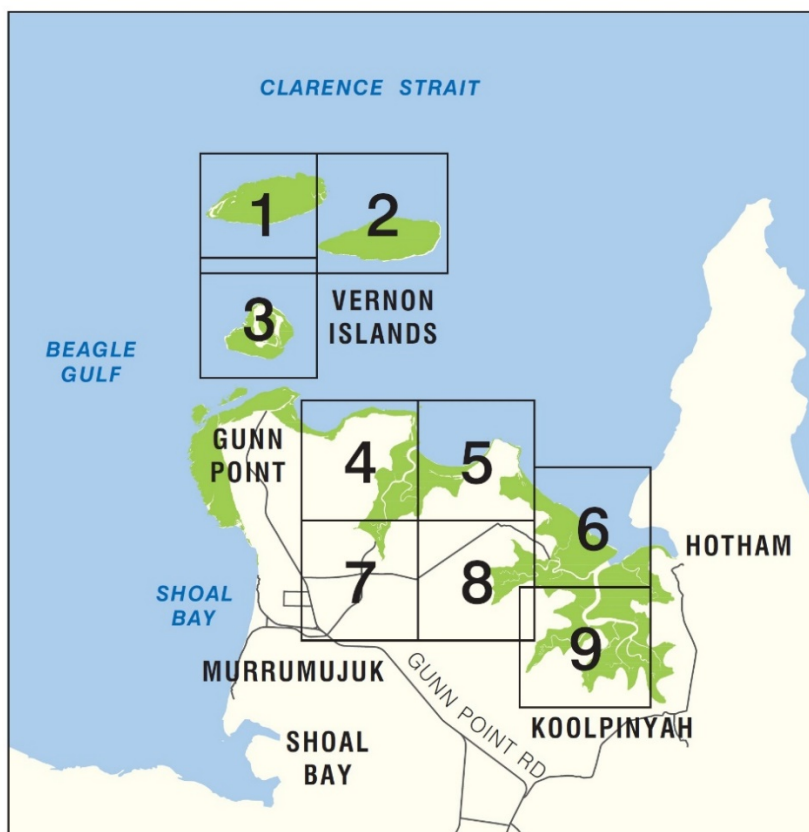
Map Index

Mangroves of the Darwin Region – Native Point to Adelaide River, 1996-2016.

The spatial data details for this survey are described in the [Metadata](#) record.

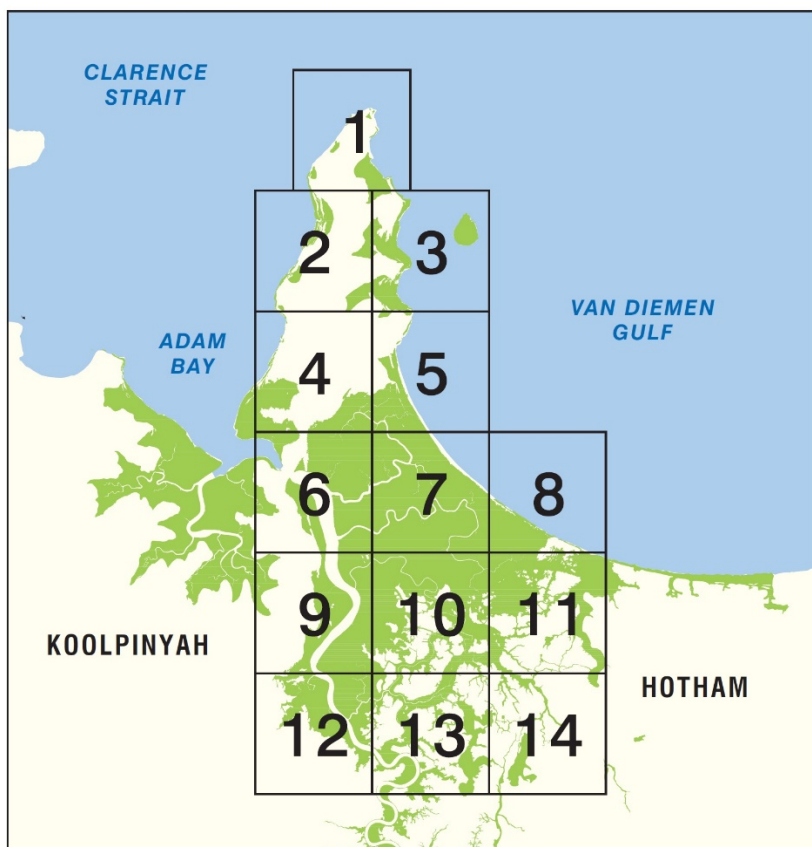
The map series is divided into three areas, Vernon Islands-Saltwater Arm, Cape Hotham-Adelaide River and Adelaide River Upper Reaches.





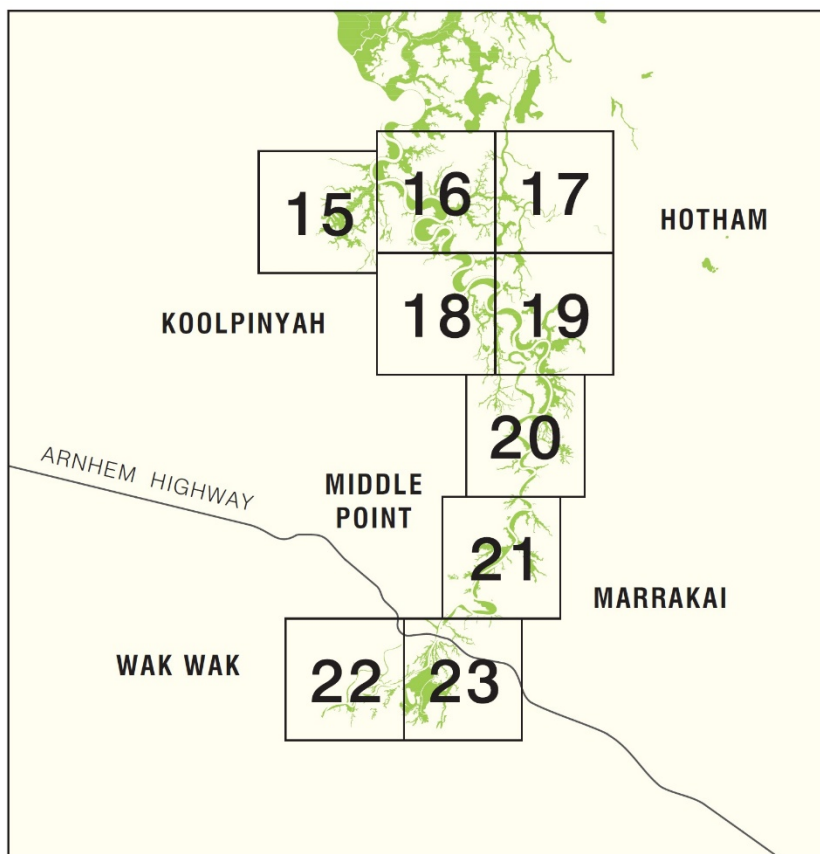
Instructions

Please click on a map sheet to download the pdf map. (file sizes are between 3mb to 5.3mb)



Instructions

Please click on a map sheet to download the pdf map. (file sizes are between 3.6mb to 8.5mb)



Instructions

Please click on a map sheet to download the pdf map. (file sizes are between 4.2mb to 5mb)

For further information, please contact

Department of Environment, Parks and Water Security
Director, Land Assessment, Rangelands Division

Level 3, Goyder Centre, 25 Chung Wah Tce, Palmerston, Northern Territory

Email: rangelands@nt.gov.au

Web: <https://nt.gov.au/environment/soil-land-vegetation>

